PROJECT EXCELLENCE AWARDS

Presented by Gary Valentine, Executive Director of Project Development





KENTUCKY 80 IN HAZARD PAVEMENT AND ROADWAY REHABILITATION PROJECT

District 10 Project Development Team





Concrete-Asphalt Joint



Pre – Construction Water Undercutting Existing Roadway



Shoulder Undercut / Debris from Coal Haul





Concrete Patching



Pavement Failure



Pavement Cracks




Construction



School Access



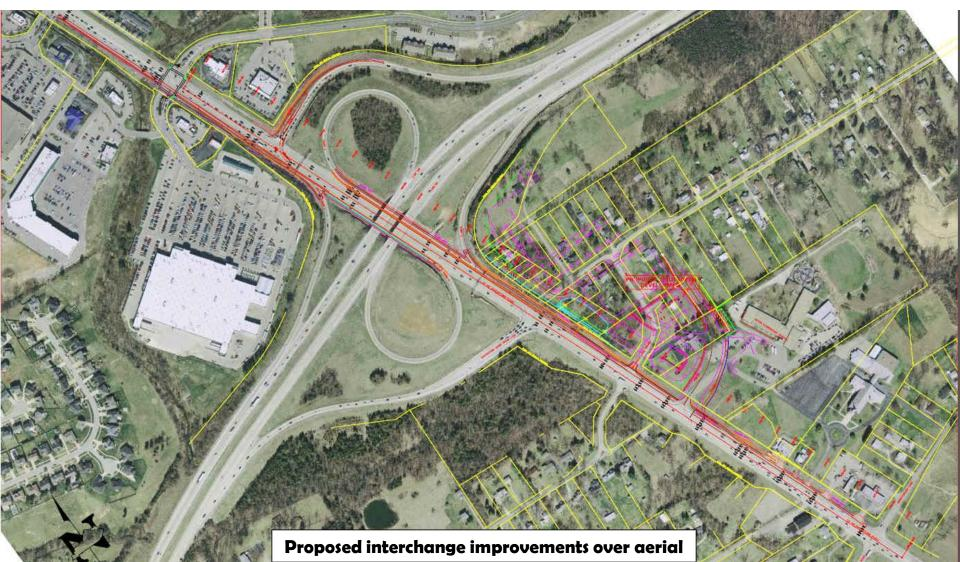


Coordinated with the school district for their new construction

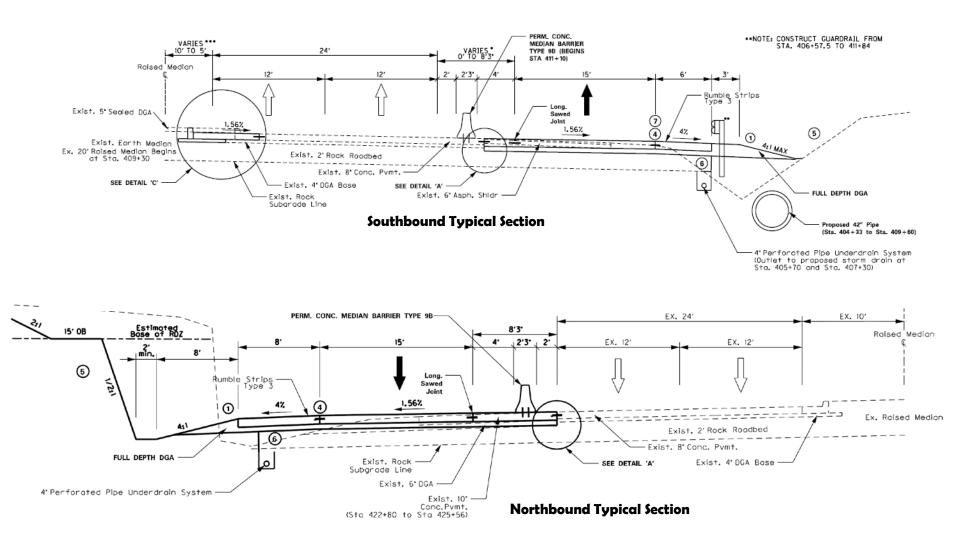




Item No. 5-264.00/264.10 Interchange Improvements to US 31E (Bardstown Rd) at I-265




Item No. 5-264.00/264.10 Interchange Improvements to US 31E (Bardstown Rd) at I-265

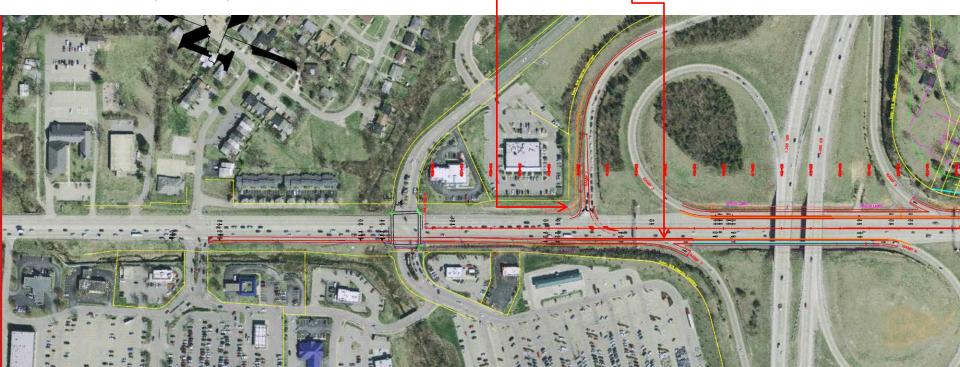




View of ramp widened at the intersection with US 31E and beginning section of concrete barrier with crash cushion (Looking west)



Entrance Ramps to I-265 – before & after (Looking south)





Roadwork complete

(Looking south)





Approaching I-265 – before & after (Looking north)







NB to EB ramp from US 31E to I-265 Also newly exposed rock face and relocated truss sign support (Looking south)

Roadwork complete (Looking north)



US 31W Simpson County

Five Lane Urban Widening From MP 4.40 to MP 5.27

2-Lane Rural to 5-Lane Urban

BEFORE

AFTER



MACEDONIA SPUR INTERSECTION REALIGNMENT WITH MEMORIAL DRIVE

BEFORE

DURING CONSTRUCTION





MACEDONIA SPUR INTERSECTION REALIGNMENT WITH MEMORIAL DRIVE

EXISTING MACEDONIA SPUR SKEWED APPROACH

REALIGNED INTERSECTION



DIVERSION FOR BOX CULVERT CONSTRUCTION



DRAINAGE STRUCTURES

8'X8' BOX CULVERT

8'X4' BOX CULVERT



US 31W & KY 1008 INTERSECTION IMPROVEMENTS

KY 1008 TURN LANE ADDED

LARGER RADII FOR TRUCK TURNS ON TO KY 1008





DANVILLE CONNECTOR



Item No. 7-210.00 District 7 Lexington Project Development Team



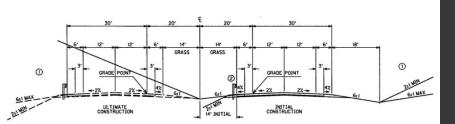
Public Involvement

- Began the project with an Intermediate Planning Study to establish the public's project vision
- Formed a Citizens' Advisory Group
- Meetings with the general public, CAG, and civic leaders





Design Obstacles







- Connect KY33-KY34
- Ultimate/Initial design with separate shareduse path
- Limiting access
- Maintain rural setting
- Raw water feed to the city of Danville
- Construction Rev. for a roundabout with contractor waiting









Final Project

2000 SYP: R - \$3,600,000 • U - \$500,000 C - \$5,000,000 Total - \$9,100,000 2014 Project Completion • R - \$1,121,299.07 • U - \$513,000.00 C - \$7,398,581.91 • Total - \$9,032,880.98

Letting Date
June 15, 2012

Open to Traffic
November 14, 2013

The District has received positive feedback on the roadway, roundabout, and the shared-use path.



PROJECT EXCELLENCE AWARDS

Thank You!

